
## Devon County Sites and Monuments Register

<b>Parish</b> Ringmore Near Kingsbridge	National Grid Reference Number (leave blank) SX 653 462		(leave blank)
Subject Boundary of "Moorgate" and "Higher Heles"	ossible)		
and Higher Heles Description, history, field notes and (Ploase fill in a separate sheet for each Rectangular, single of 60m X 40m. Site lies on a No visible earthwork. Moch hedge bisecting the site	ach separate item) ditched enclosure, a gentle south-wes derate lynchet acr	about Photo t slope. 22/7/1 oss the W fiel	1991 DAP/PF1
Please continue overleaf if necessar	y		
Owner/ Tenant Name and addre Mr M.Capps Higher Manor Farm Ringmore	Mr Me	corder Name and addres s Rosemary Robinson adow Cottage rbourneford	

South Brent




DAP/PF 1

## Devon County Sites and Monuments Register

<b>Parish</b> Ringmore Near Kingsbridge	National Grid Refer	National Grid Reference Number (leave blank) SX 646 477		
Subject Boundary of Higher and Lower Four Acre.	Measurements (Sketch with scale overleaf if possible)			
Description, history, field notes (Please fill in a separate sheet for Single ditched circ 60 - 70m. Site lies in south-east slope.	each separate item) ular enclosure, dia		Reference for each purce of information Photo DAP/SE8 27/6/1990 (Winter wheat)	Date of each entry 1991
		-		
Please continue overleaf if necess	ary			
Owner/Tenant Name and add R Cundy and Sons (Farms (M.K.Pearson) Langston Kingston	s) Ltd	corder Name a frs Rosemary feadow Cotta farbournefor South Brent	Robinson ge	


Please return completed forms to: County Sites and Monuments Register, County Hall, Topsham Road, Exeter,



## **Devon County Sites and Monuments Register**

1

Parish	National Grid R	eference	Number (leave blank)	
Ringmore Near Kingsbridge	SX 645463	5		
Subject Boundary of "Higher Park" and "Inner Spe		(Sketch with scale o	verleaf if possible)	
Description, history, field r (Please fill in a separate she	otes and other information. et for each separate item) ular single ditcher ). Two dark rectant on a steep south-et of the ridge, with	d enclosure, gular internal ast slope, h a possible	Reference for each proce of information Photo DAP/PF5 22/7/1989 (grass)	Date of each entry 1991
Please continue overleaf if ne	cessary			
Owner/Tenant Name and Mr R.Perraton Lower Manor Farm Ringmore		Recorder Name Mrs Roseman Meadow Cott Harbournefo South Brent	ry Robinson age ord	



DAP/PFS